

Specimen Address, Specimen Town

Overall Flood Risk



Complies with relevant Law Society practice notes on flood risk in property transactions.

Site plan



Search Results

Z	Rivers and the Sea High	page 3	Groundwater Moderate	page 6
	Historic Flood Identified	page 4	FloodScore™ Very High	page 7
	Flood Defences Yes	page 4	NPPF Requirements Yes	page 2
\bigcirc	Surface Water Significant	page 5		

Full assessments for other environmental risks are available in other Groundsure searches including Groundsure Review report. Contact Groundsure or your search provider for further details.



info@groundsure.com 08444 159 000 Ref: Floodview-High_floodview_11bb Your ref: GS-TEST Grid ref: 525291 410591 Date: 27 September 2019



Ref: Floodview-High_floodview_11bb Your ref: GS-TEST Grid ref: 525291 410591

Overview of findings and recommendations

To save you time when assessing the report, we only provide maps and data tables of features within the search radius that we have identified to be of note. These relate to environmental risks that may have liability implications, affect insurance premiums, property values and/or a lender's willingness to lend.

You can view the fully comprehensive library of information we have searched on page 10.

Flood Risk

Flood risk

An elevated level of flood risk has been identified at the property. Key recommended next steps:

- investigate the insurance on offer for the property to ensure any implications on premiums are fully understood before completion
- an elevated risk of groundwater flooding has been identified at the site. This will be more of an issue for properties with a basement or other section below ground. Further advice on groundwater flooding has been produced by the Environment Agency and the Local Government Association and can be found at <u>https://assets.publishing.service.gov.uk/government/uploads/system/uploads/attachment_data/file/297</u> <u>421/flho0911bugi-e-e.pdf</u>
- consider purchasing a more detailed flood risk assessment for the property from a flood risk specialist.
 Groundsure currently does not offer these searches but our customer services team will be able to provide contact details of our preferred suppliers of those reports
- investigate the various forms of flood resistance and resilience measures that will help protect your property in the event of a flood

National Planning Policy Framework (NPPF)

A full flood risk assessment will be required at the site in the event that it will be developed/redeveloped. The NPPF states that the flood risk assessment should identify and assess the risks of all forms of flooding to and from the development and demonstrate how these flood risks will be managed so that the development remains safe throughout its lifetime, taking climate change into account. Those proposing developments should take advice from the emergency services when producing an evacuation plan for the development as part of the flood risk assessment.

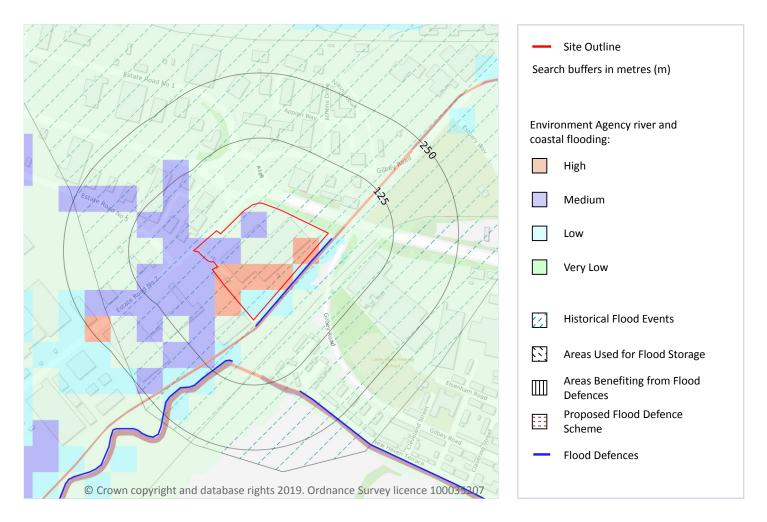


Specimen Address, Specimen Town

Ref: Floodview-High_floodview_11bb Your ref: GS-TEST Grid ref: 525291 410591

Flood Risk

Risk of flooding from rivers and the sea



Risk of flooding from rivers and the sea

The property has a High chance of flooding in any given year, according to Risk of Flooding from Rivers and Sea (RoFRaS) data. This could cause problems with insuring the property against flood risk.

RoFRaS assesses flood risk from rivers and the sea in England and Wales, using local data and expertise. It shows the chance of flooding from rivers or the sea, taking account of flood defences and the condition those defences are in. The RoFRaS model uses local water level and flood defence data to model flood risk. See below for explanation of the RoFRaS levels of flood risk.

Please see **page 2** for further advice.

Environment Agency RoFRaS risk ratings





Ref: Floodview-High_floodview_11bb Your ref: GS-TEST Grid ref: 525291 410591

Very Low	Low	Medium	High
The chance of flooding from rivers or the sea is considered to be less than 1 in 1000 (0.1%) in any given year.	The chance of flooding from rivers or the sea is considered to be less than 1 in 100 (1%) but greater than or equal to 1 in 1000 (0.1%) in any given year.	The chance of flooding from rivers or the sea is considered to be less than 1 in 30 (3.3%) but greater than 1 in 100 (1%) in any given year.	The chance of flooding from rivers or the sea is considered to be greater than or equal to 1 in 30 (3.3%) in any given year.

Historical flood areas

Large scale flooding has been recorded in the area where the property is located in the past.

A record of a flood in previous years does not mean that an area will flood again, especially as this information does not take account of flood management schemes and improved flood defences. Equally, absence of a historic flood event for an area does not mean that the area has never flooded, but only that it doesn't appear in Environment Agency national data.

As flood risks may or may not have changed, this requires further investigation.

Distance	Direction	Date of Flood	Flood Source	Flood Cause	Type of Flood
0	on site	1953-01-31 1953-02-01	Other	Overtopping of defences	Tidal

This information is collated from a database showing the individual footprint of every historic flood recorded by the Environment Agency. Please note this doesn't include records held by individual local offices.

Flood Defences

Flood defences

There are flood defences built in the vicinity of the property. Flood defences seek to reduce the risk of flooding and to safeguard life, protect property, sustain economic activity and the natural environment. Flood defences are designed to protect against flood events of a particular magnitude, expressed as risk in any one year.

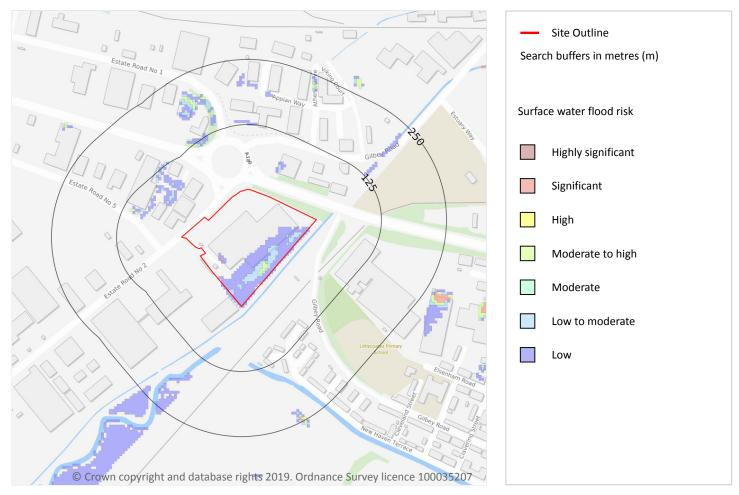
Please see **page 2** for further advice.





Ref: Floodview-High_floodview_11bb Your ref: GS-TEST Grid ref: 525291 410591

Surface water flood risk



Surface water flood risk

The property is likely to be prone to flooding following extreme rainfall, which may have an impact on insuring the property against flood risk.

The area in which the property is located has been assessed to be at a Significant risk of surface water flooding. This area is considered to have a 1 in 30 probability of surface water flooding due to rainfall in a given year to a depth of between 0.3m and 1.0m. However, as is the case with probability statistics and predictions, this information should be used as a guideline only. The area may flood several years in a row, or not at all for many years. Modern urban drainage systems are typically built to cope with rainfall events between 1 in 20 and 1 in 30 years, though some older ones may flood in a 1 in 5 year rainfall event.

These risk calculations are based on Ambiental Risk Analytics maps.





Ref: Floodview-High_floodview_11bb Your ref: GS-TEST Grid ref: 525291 410591

Groundwater flooding



Ambiental data indicates that the property is in an area with a moderate risk of groundwater flooding. Should a 1 in 100-year groundwater flood event occur, groundwater levels may affect basement areas. Properties without basements are are not considered to be at risk from this level of groundwater flooding.

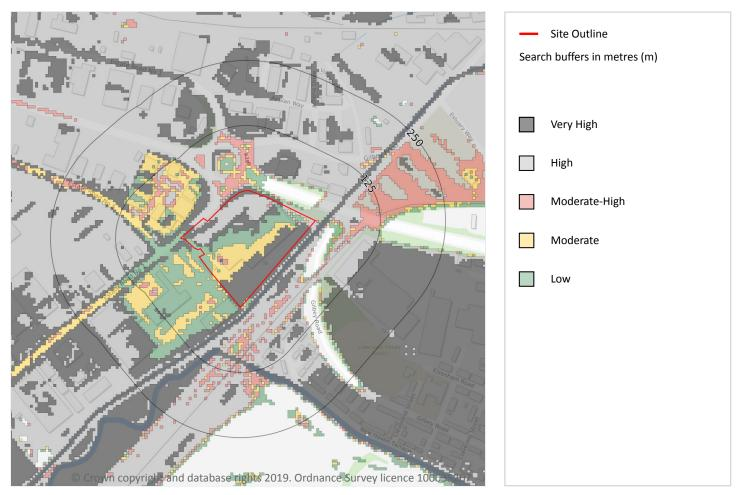
Some of the responses contained in this report are based on data and information provided by the Natural Environment Research Council (NERC) or its component body British Geological Survey (BGS). Your use of any information contained in this report which is derived from or based upon such data and information is at your own risk. Neither NERC nor BGS gives any warranty, condition or representation as to the quality, accuracy or completeness of such information and all liability (including for negligence) arising from its use is excluded to the fullest extent permitted by law. Your use of the data/report/assessment constitutes your agreement to bring no claim against NERC or BGS in connection with it.





Ref: Floodview-High_floodview_11bb Your ref: GS-TEST Grid ref: 525291 410591

Ambiental FloodScore™



The property has been rated as having a Very High level of flood hazard.

Ambiental's FloodScore[™] rating provides an indication of the likelihood of a property being flooded from river, coastal, groundwater and/or surface water flood. The FloodScore[™] information is based on a model and should not be relied upon as fact. It is only one of the many considerations reviewed as part of a commercial insurance policy.

Other underwriting considerations may include whether the building has been raised, are the contents raised off the floor, the construction type, business type, whereabouts the flooding impacts the property and the likelihood of business interruption such as access restrictions due to flood waters. As a property owner, understanding the risk to your property is valuable and adding flood resilience measures to the property, where known to be at risk, may help getting insurance or reducing the premium or excess charged by an insurer.





Ref: Floodview-High_floodview_11bb Your ref: GS-TEST Grid ref: 525291 410591

Flood map for planning



The Environment Agency Flood Zone information is used within the planning system to help determine whether flood risk assessments are required for development. This guidance forms part of the National Planning Policy Framework (NPPF). The different Flood Zones are classified as follows (note that the risk values stated below do not take into account any flood defences -see the RoFRaS data for a rating that takes flood defences into account):

Zone 1 – little or no risk with an annual probability of flooding from rivers and the sea of less than 0.1%.

Zone 2 – low to medium risk with an annual probability of flooding of 0.1-1.0% from rivers and 0.1-0.5% from the sea.

Zone 3 (or Zone 3a) – high risk with an annual probability of flooding of 1.0% or greater from rivers, and 0.5% or greater from the sea.

Zone 3b – very high risk with the site being used as part of the functional flood plain or as a Flood Storage Area.

Owners of properties within Zone 2 and Zone 3 are advised to sign up to the Environment Agency's Flood Warning scheme. The Flood Zone(s) found at the property are shown in the table below.





Ref: Floodview-High_floodview_11bb Your ref: GS-TEST Grid ref: 525291 410591

Distance	Direction	Description
0	on site	Flood zone 2
0	on site	Flood zone 2
0	on site	Flood zone 2
0	on site	Flood zone 2
0	on site	Flood zone 2
0	on site	Flood zone 2
0	on site	Flood zone 3
0	on site	Flood zone 3
0	on site	Flood zone 3

This data is sourced from the Environment Agency / Natural Resources Wales





Ref: Floodview-High_floodview_11bb Your ref: GS-TEST Grid ref: 525291 410591

Datasets searched

This is a full list of the data searched in this report. If we have found results of note we will state "Identified". If no results of note are found, we will state "Not identified". Our intelligent filtering will hide "Not identified" sections to speed up your workflow.

Flood Risk	
Risk of flooding from rivers and the sea	Identified
Flood storage areas: part of floodplain	Not identified
Historical flood areas	Identified
Areas benefiting from flood defences	Not identified
Flood defences	Identified
Proposed flood defences	Not identified
Surface water flood risk	Identified
Groundwater flooding	Identified





Specimen Address, Specimen Town

Ref: Floodview-High_floodview_11bb Your ref: GS-TEST Grid ref: 525291 410591

Flood information

The Flood Risk Assessment section is based on datasets covering a variety of different flooding types. No inspection of the property or of the surrounding area has been undertaken by Groundsure or the data providers. The modelling of flood hazards is extremely complex and in creating a national dataset certain assumptions have been made and all such datasets will have limitations. These datasets should be used to give an indication of relative flood risk rather than a definitive answer. Local actions and minor variations, such as blocked drains or streams etc. can greatly alter the effect of flooding. A low or negligible modelled flood risk does not guarantee that flooding will not occur. Nor will a high risk mean that flooding definitely will occur. Groundsure's overall flood risk assessment takes account of the cumulative risk of river, coastal, surface water (pluvial), and groundwater flooding and historic flood events.

Risk of flooding from rivers and the sea

This is an assessment of flood risk for England and Wales produced using local data and expertise, provided by Environment Agency. It shows the chance of flooding from rivers or the sea presented in categories taking account of flood defences and the condition those defences are in. The model uses local water level and flood defence data to model flood risk.

Historic flood events

Over 86,000 events are recorded within this database. This data is used to understand where flooding has occurred in the past and provides details as available. Absence of a historic flood event for an area does not mean that the area has never flooded, but only that Environment Agency/Natural Resources Wales do not currently have records of flooding within the area. Equally, a record of a flood footprint in previous years does not mean that an area will flood again, and this information does not take account of flood management schemes and improved flood defences.

Surface water flooding

Ambiental Risk Analytics surface water flood map identifies areas likely to flood following extreme rainfall events, i.e. land naturally vulnerable to surface water or "pluvial" flooding. This data set was produced by simulating 1 in 30 year, 1 in 100 year, 1 in 250 year and 1 in 1000 year rainfall events. Modern urban drainage systems are typically built to cope with rainfall events between 1 in 20 and 1 in 30 years, though older ones may even flood in a 1 in 5 year rainstorm event.

Proposed flood defences

The data includes all Environment Agency/Natural Resources Wales's projects over £100K that will change or sustain the standards of flood defence in England and Wales over the next 5 years. It also includes the equivalent schemes for all Local Authority and Internal Drainage Boards.

Flood storage areas

Flood Storage Areas may also act as flood defences. A flood storage area may also be referred to as a balancing reservoir, storage basin or balancing pond. Its purpose is to attenuate an incoming flood peak to a flow level that can be accepted by the downstream channel. It may also delay the timing of a flood peak so that its volume is discharged over a longer time interval. These areas are also referred to as Zone 3b or 'the functional floodplain' and has a 5% or greater chance of flooding in any given year, or is designed to flood in the event of an extreme (0.1%) flood or another probability which may be agreed between the Local Planning Authority and Environment Agency/Natural Resources Wales, including water conveyance routes. Development within Flood Storage Areas is severely restricted.







Specimen Address, Specimen Town

Ref: Floodview-High_floodview_11bb Your ref: GS-TEST Grid ref: 525291 410591

Groundwater flooding

Groundwater flooding is flooding caused by unusually high groundwater levels. It occurs as excess water emerging at the ground surface or within underground structures such as basements. Groundwater flooding tends to be more persistent than surface water flooding, in some cases lasting for weeks or months, and it can result in significant damage to property. This risk assessment is based on a 5m Digital Terrain Model (DTM) and 1 in 100 year and 1 in 250 year return periods.

Conveyancing Information Executive and our terms & conditions

IMPORTANT CONSUMER PROTECTION INFORMATION

This search has been produced by Groundsure Ltd, Sovereign House, Church Street, Brighton, BN1 1UJ. Tel: 08444 159 000. Email: info@groundsure.com. Groundsure adheres to the Conveyancing Information Executive Standards.

The Standards

- Conveyancing Information Executive Members shall act in a professional and honest manner at all times in line with the Conveyancing Information Executive Standards and carry out the delivery of the Search with integrity and due care and skill.
- Compliance with the Conveyancing Information Executive Standards will be a condition within the Conveyancing Information Executive Member's Terms and Conditions.
- Conveyancing Information Executive Members will promote the benefits of and deliver the Search to the agreed standards and in the best interests of the customer and associated parties.

Complaints Advice

If you have a query or complaint about your search, you should raise it directly with the search firm, and if appropriate ask for any complaint to be considered under their formal internal complaints procedure.

If you remain dissatisfied with the firm's final response, after your complaint has been formally considered, or if the firm has exceeded the response timescales, you may refer your complaint for consideration under The Property Ombudsman scheme (TPOs). The Ombudsman can award up to £5,000 to you if the Ombudsman finds that you have suffered actual financial loss and/or aggravation, distress or inconvenience as a result of your search provider failing to keep to the Standards.

Please note that all queries or complaints regarding your search should be directed to your search provider in the first instance, not to TPOs.

COMPLAINTS PROCEDURE: If you want to make a complaint, we will:

- acknowledge it within 5 working days of receipt
- normally deal with it fully and provide a final response, in writing, within 20 working days of receipt
- liaise, at your request, with anyone acting formally on your behalf

Complaints should be sent to:

Operations Director, Groundsure Ltd, Sovereign House, Church Street, Brighton, BN1 1UJ. Tel: 08444 159 000. Email: <u>info@groundsure.com</u> If you are not satisfied with our final response, or if we exceed the response timescales, you may refer the complaint to The Property Ombudsman scheme (TPOs): Tel: 01722 333306, E-mail: <u>admin@tpos.co.uk</u> We will co-operate fully with the Ombudsman during an investigation and comply with their final decision.

Groundsure's Terms and Conditions can be viewed online at this link: <u>https://www.groundsure.com/terms-and-conditions-jan-</u>2020/







Ref: Floodview-High_floodview_11bb Your ref: GS-TEST Grid ref: 525291 410591

Important consumer protection information

All of the advice and reports that Groundsure produces are covered by a comprehensive Remediation Contribution policy to ensure customers are protected, see https://www.groundsure.com/remediation for full details.

Data providers

Groundsure works with respected data providers to bring you the most relevant and accurate information in your Floodview report. To find out who they are and their areas of expertise see https://www.groundsure.com/sources-reference.



